# Village Visit-Battapur, Mortad – Nizamabad






#### Village

#### Geography

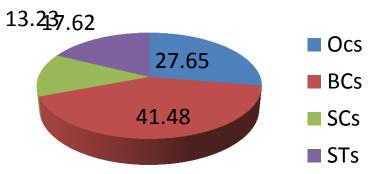
- Battapur is surrounded by Kammarapalie Mandal-South, Mortad Mandal-South, Ibrahimpatnam Mandal-East, Balkonda Mandal-west.
- located 56 KM towards East from District head quarters Nizamabad. 15 KM from Morthad.

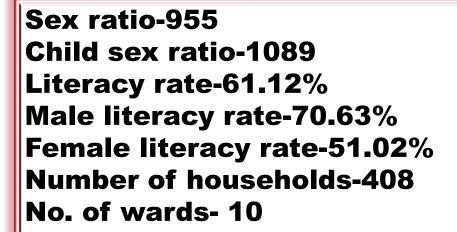
Demography

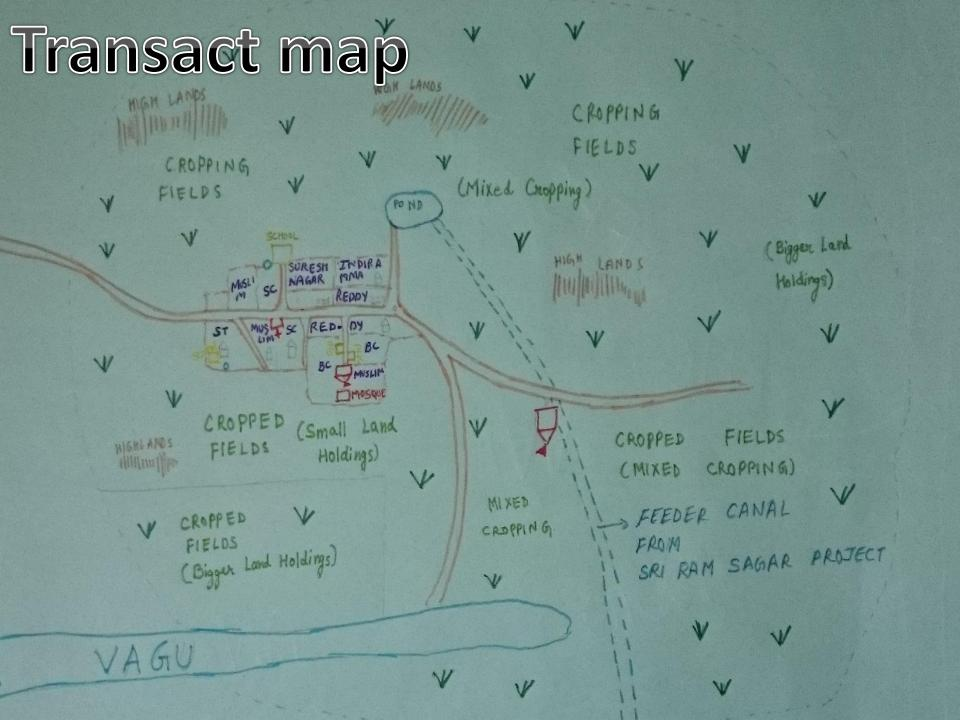




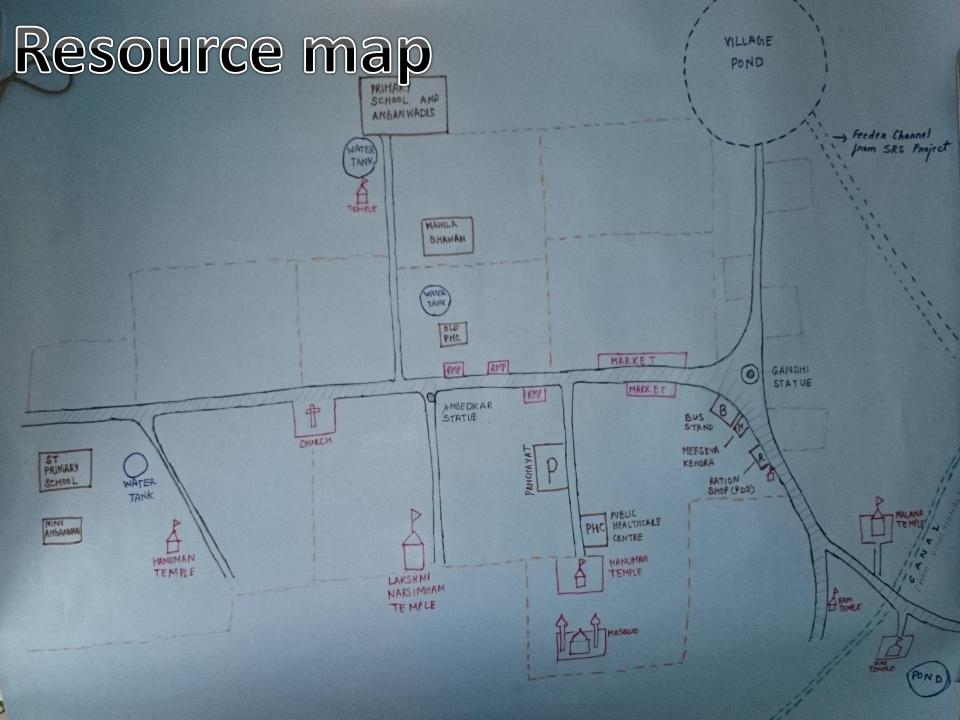
### community wise population



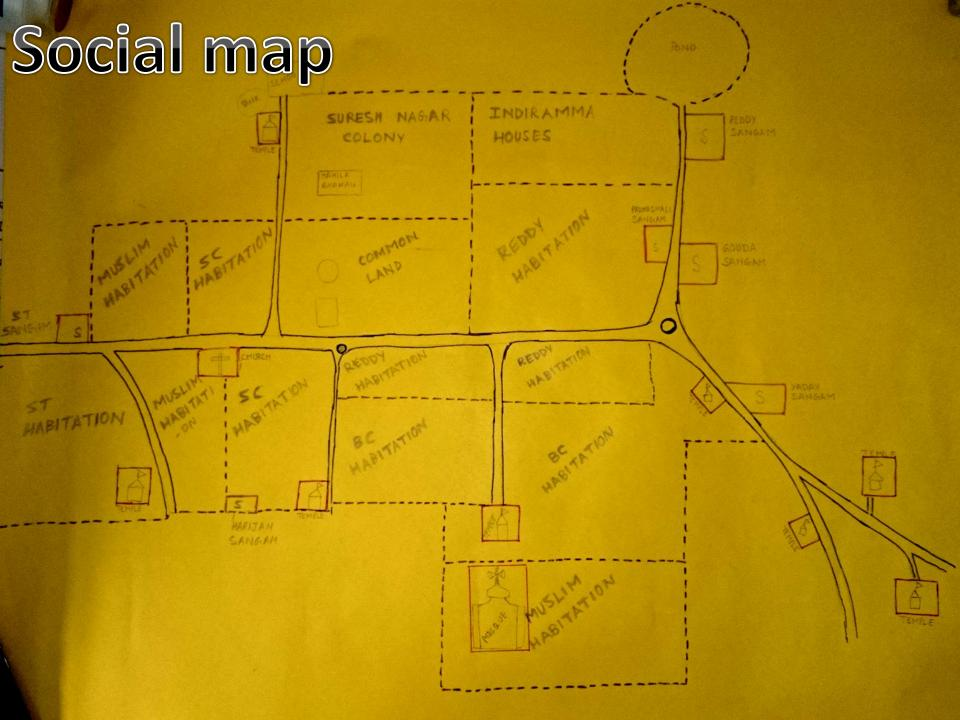













#### **VENN DIAGRAM**



# Chapati diagram





AN - ANGANWADI
MS - MAHILA SANGAM
MSW - MEE - SEWA
PHC - PRIMARY HEALTH CENTRE
FPS - FAIR PRICE SHOP
PS - PRIMARY SCHOOL
ANM - AUXILARY NURSE MIDWIRE
BANK

PSN - POLICE STATION
PO - POST OFFICE
PSL - PRIVATE SCHOOL
HIGH SCHOOL



#### **RANKING**

PERSONS PROBLEMS	PADHA	487N	AFACAL	SHAMANTA	SKT TROPA	Christophe-	PRABHAKAR	SANARDAN T	TOTAL	RANKING	
SANITATION	2	2	1	1	2	10	2	10	30	I	
GRAVE YARD FACILITIES	10	10	10	2	1	1	1	7	42	I	
EDUCATION	9	7	5	9	3	9	9	9	60	VII	
HOUSING	1	1	2	8	4	8	10	2	36	I	
EMPLOYMENT	7	9	6	3	5	2	4	6	42	IV	
HEALTH	3	4	4	7	8	7	7	8	48	1	
TRANSPORT	6	5	8	4	7	-5	8	-3	46	121(7)	
ELECTRICITY	4	6	3	10	10	3	6	4	46	V	
DRINKING WATER	5	3	7	6	6	4	3	5	39	III (	
TRRIGATION WATER	8	8	9	5	9	6	5	1	51	III .	
	133	375 375	7 CACHOR	Anay	The tolky	E A STATE OF THE S	AUS SPA	FARMER			

## Seasonality

	1	Jan Feb Warer Why War June July Mas 30h Oct 1711 800											
Out I	Zan	Feb	Wareh	Mpril	way	Just	247	bus .	sugh	00)	4744	800	
Rice	×	×	×	×	×	1	~	1	1	-	1	×	
			×										
			×										
- Sangit	1	×	×	×	×	×	Y	-	-	-	-	-	
348	*	*	×	*	×	1	~	-	1	*	*	×	
3	1	×	×	*	×	×	×	~		-			
No.		V	×	*	*	*	*	×	×	×	~	y	

#### **Experience**

- More opportunity to interact with fun element.
- More involvement of villagers makes output more reliable.
- PRA tools enabled us to grasp village profile in depth.
- Helped us to understand the socio-economic and infrastructural aspect of the village.





















- we as a team have been given a wonderful opportunity to interact with villagers at the grass root level and learn the real problems of rural India.
- There is wonderful communal harmony which prevails in the village.
- Primary school has a English medium facility and the learning outcome has been satisfactory.
- We have learn about different cropping pattern and several agricultural practices.
- The Mee-seva facility in village is working very well.
- The overall key learning for us is that policy making should be done keeping in mind the villages at the grass root level rather than being done keeping in mind the power centres which are mainly urban areas.

# ISSUE

- No employment generation
- Poor drainage system
- No grave yard
- Lack of infrastructure
- Poor implementation of government programmes
- No high school
- No irrigation water
- Drinking water with high fluoride content

#### Suggestion/Recommendations

- Systematic and planned garbage collection
- A Knowledge centre can be set up by the villagers with the help of village development committee.
- Efficient water management through storage tanks in the fields and soil health restoration through timely addition of manure and sand from the dried up lakes and other water bodies
- Pooling of waste lands for graveyard.

- Bus stand facility should be provided and the frequency of number of buses should be increased.
- A high school should be constructed.
- Lift irrigation facility should be provided from the Godavari river.
- Effective implementation of government scheme like MNREGA, IYA, NBA etc.



Thank You